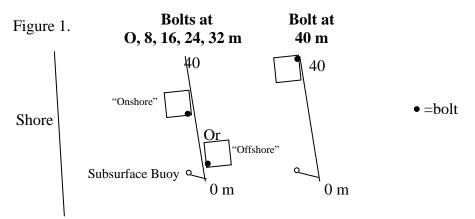
#### **SBCLTER Protocols**

General site descriptions and GPS coordinates are detailed in files "Site Description.xls". The permanent transects at each of the four sites are sampled bi-monthly to monitor the kelp forest community. Each site has 2 permanent 40 meter (m) transects marked with either subsurface buoys on parking bumpers or tygon tubing on yellow rebar stakes. Each transect has six permanent markers (eyebolts or rebar stakes) placed at distances of 0, 8, 16, 24, 32, and 40 meters along each transect. Hereafter, the permanent markers (bolts or rebar) will be referred to as bolts. Most transects run parallel to shore from west to east, generally at headings of 80° or 90°. Before sampling is begun, a surveyor's transect tape is attached to the 0 m bolt, swum through the eyes of 8, 16, 24, 32, and 40 m bolts of the transect, pulled taut, and attached to the 40 m bolt. Sampling is then begun.

#### **Quadrat Sampling**

The purpose of quadrat sampling is to determine the abundance of small cryptic and/or abundant common invertebrates and algae. At each of the six permanent bolts along each transect a diver places a three-sided 1 square meter PVC frame on the bottom such that the transect tape forms the fourth side of the PVC frame. The diver then records the number of all target species within the  $1m^2$  area. This area is defined by a PVC frame and a transect tape. Substrate beneath understory algae is searched. Epiphytic target species ARE counted (i.e. *Styela* growing on *Cystoseira*). However, neither the substrate nor the organisms attached to it are removed to facilitate sampling of organisms hidden from view.

Quadrats are oriented along the transect in the following manner: at the 8 m, 24 m and 40 m bolts the PVC frame is placed on the onshore side of the transect, at the 0 m 16 m and 32 m bolts the frame is placed on the offshore side of the transect. The PVC frame is positioned such that the bolt is located in the corner closest to the 0 m end of the transect for all distances except the 40 m bolt; at the 40 m bolt, the frame is positioned in the corner furthest from the 0 m end of the transect (Figure 1). Thus the 0 m quadrat samples the 1 m<sup>2</sup> area between 0 m and 1 m on the offshore side of the transect, while the 40 m quadrat samples the 1 m<sup>2</sup> area between 39 m and 40 m onshore of the transect.



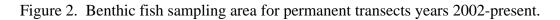
#### Last Modified:5/6/2009

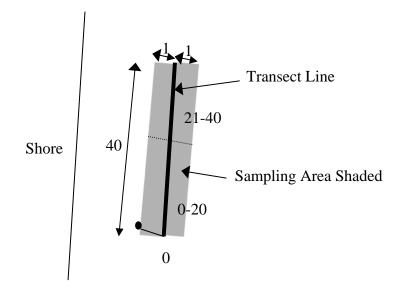
Quad Species List					
SP_CODE	GENUS	SPECIES	SIZE	COMMON_NAME	
AMS	Asterina	miniata	small (<25mm)	Bat Star	
ANAR	Anthopleura	artemisia		Moonglow Anemone	
ANSP	Anthopleura	spp.		Aggregating anemone	
BAEL	Balanophyllia	elegans		Orange Cup Coral	
BLD	Blade Unidentified				
CHOV	Chaceia	ovoidea		Wart Necked Piddock	
COCA	Conus	californicus		Califonia Conus	
CUMI	Cucumaria	miniata			
CUSA	Cucumaria	salma			
CYJ	Cystoseira	osmundaceae	juvenile (<5cm diam)		
CYSP	Cypraea	spadicea		Chestnut Cowry	
DIOR	Diopatra	ornata		Ornate Tube Worm	
DIS	Dermasterias	imbricata	small (<25mm)	Leather Star	
EAJ	Eisenia	arborea	(<5 cm stipe length)		
EGJ	Egregia	menziesii	juvenile (<1m height)	Feather Boa Kelp	
EUQU	Eupentacta	quinquesemita			
LA	Lytechinus	anamesus		White Urchin	
LFJ	Laminaria	farlowii	juvenile (<15cm bld width)		
LIGS	Lithopoma	spp.	small (<25mm)	Wavey Turbin Snail	
MIID	Mitra	idae		Ida's Mitre	
MPJ	Macrocystis	pyrifera	juvenile (<1m height)	Kelp	
NONO	Norrisia	norrisi		Norris's Topsnail	
OKS	Orthasterias	koehleri	small (<25mm)	Rainbow Star	
OPES	Ophioplocus	esmarki		Brittle Star	
OPSP	Ophiothrix	spiculata		Brittle Star	
PACA	Parapholas	californica		Scaleside Piddock	
PAFI	Pachycerianthus	fimbratus		Tube Dwelling Anemone	
PAST	Paracyathus	stearnsi	•	Brown Cup Coral	
PBS	Pisaster	brevispinus	small (<25mm)	Short Spined Sea Star	
PGS	Pisaster	giganteus	small (<25mm)	Giant Sea Star	
PHS	Pycnopodia	helianthoides	small (<25mm)	Sun Star	
POPL	Polyclinum	planum	•	Elephant Ear Tunicate	
POS	Pisaster	ochraceus	small (<25mm)	Ochre's Sea Star	
DTI	Dtamaanhana	californica	juvenile (<20 cm stipe		
PTJ PTTR	Pterygophora	trialata	length)	Festive Murex	
SABW	Pteropurpura Sabellid Worm	trialata	·	Sabellid or Spirobid Worm	
SABW	Strongylocentrotus	franciscanus	·	Red Urchin	
SFL		franciscanus	large (>25mm) small (<25mm)	Red Urchin	
SKE	Strongylocentrotus Small Kelletia	manerscanus	sinan (<23inin)	Kellet's Welk	
SRE	Strongylocentrotus	•	large (>25mm)	Purple Urchin	
SPS	•••	purpuratus	small (<25mm)	Purple Urchin	
SPS	Strongylocentrotus Stylela	purpuratus	Sillali (<2311111)	Stalked Tunicate	
TEAU	Tethya	montereyensis aurantia	•	Orange Puffball Sponge	
TESP	Tegula		·	Black Turbin Snail	
URLO	Urticina	spp. lofotensis	·	Rose Spotted Anemone	
URPI	Urticina	piscivora	·	Fish Eating Anemone	
UKFI	Unucilia	piscivola	•	Fish Lating Antiholie	

### **Quad Species List**

## **Benthic "Cryptic" Fish Sampling**

The purpose of Benthic Fish sampling is to determine the abundance of common small or cryptic fish that can be counted in a 1m wide area on each side of the 40m transect. Benthic Fish sampling is performed by a diver slowly swimming the length of the 40m transect twice, once each on the onshore and offshore sides of the transect tape. As the diver swims, he/she holds a 1m long bar perpendicular to the transect tape and records the size and abundance of all targeted species encountered in the 40 x 2 m area. The total area sampled is 80 m<sup>2</sup> (Figure 2). To facilitate sampling, the abundance of each target species is recorded in each of four subsections: 0-20 m Onshore, 21-40 m onshore, 0-20 m offshore, and 21-40 m offshore. The substrate beneath understory algae is searched for target species as are the undersides of ledges and crevices. No substrate or organisms are removed to expose targeted species hidden from view. This is a permanent list of target species unlike the general fish transect. Size is recorded as Total Length to the nearest cm. as determined by the observer.





#### **Benthic Fish Species List**

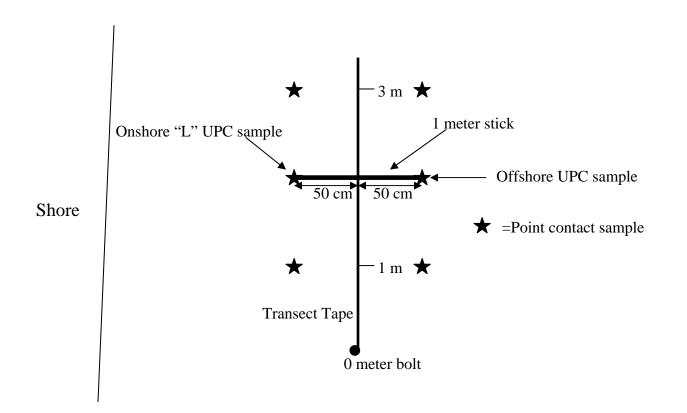
Code	Species	
AHOL	Alloclinus holderi	Island kelpfish
CLIN	Gibbonsia spp.	Crevice kelpfish
CNIC	Coryphopterus nicholsii (now Rhinogobius n.)	Blackeye goby
COTT	Cottid spp.	Sculpin
CSTI	Citharichthys stigmaeus	pacific sanddab
LDAL	Lythrypnus dalli	bluebanded goby
LHIR	Leiocottus hirundo	Lavender sculpin
NBLA	Neoclinus blanchardi	Sarcastic fringehead
OPIC	Oxylebius pictus	Painted greenling

# **UPC (Uniform Point Contact) Sampling**

#### **General UPC Methods**

The purpose of the Uniform Point Contact sampling is to determine the percentage cover of algae and sessile invertebrates along a 40m transect. A diver swims along the transect, centering a meter stick perpendicular to the transect tape at 1m intervals along the transect and records the species that intersect an imaginary vertical line (or point) positioned at each end of the meter stick (n= 80 points per transect) (Figure 3). Species are recorded from top-down as they are encountered. Species are recorded from left to right on the datasheet in such a way that primary space holders occupy the left side of the "SP\_CODE" column. Epiphytic species are not counted, but species growing on Diopatra are. Additionally, the substrate type under each point is noted and if the substrate is sand, a depth is measured to the nearest cm. Mobile organisms are not counted and thus moved when possible and necessary. All adult kelp holdfasts are counted. No blades of the following species are counted: *Macrocystis, Pterygophera, Eisenia* and *Laminaria*. Adult *Cystoseira* blades <u>ARE</u> counted.





Last Modified:5/6/2009

# **UPC Species List**

SP_CODE	GENUS	SPECIES	SIZE
AB	Abietinaria	spp.	
AL	Astrangia	lajollaensis	
ANAR	Anthopleura	artemisia	
ANPI	Antropora	pinctus	
ANSO	Anthopleura	sola	
ANSP	Anthopleura	spp.	
AR	Archidistoma	spp.	
AS	Aglaophenia	spp.	
ATM	Amphipod tube mat		
AU	Acrosorium	uncinatum	
В	Bedrock		
BA	Barnacle	spp.	
BAEL	Balanophyllia	elegans	
BCAL	Bugula	californica	
BF	Botryoglossum	farlowianum	
BL	Boulder Large		
BM	Boulder Medium		
BN	Bugula	neritina	
BO	Bossiella	orbigiana	
BR	Blady red	spp.	
BRA	Branching Red Algae	spp.	•
BS	Boulder Small	spp.	•
C	Cobble		•
CAL	Calliarthron	cheilosporioid	•
CC	Chondracanthus	corymbifera	
CF	Callophyllis	flabellulata	•
CG	Cladophora	graminea	
СН	Cystoseira	osmundaceae	Holdfast
CHOV	Chaceia	ovoidea	11010101050
CHPR	Chelyosoma	productum	•
CILU	Cirriformia	luxuriosa	•
CL	Clavelina	spp.	•
CO	Corallina	officinalis	
COF	Codium	fragile	•
CP	Colpomenia	spp.	•
CRGI	Crassadoma	gigantea	•
CROC	Crisia	occidentalis	•
CUPI	Cucumaria	piperata	•
CUSA	Cucumaria	salma	•
CY	Corynactis	californica	•
CZ	Chondracanthus	spinosa	·
DC	Diaperoecia	californica	·
DIOR	Diopatra	ornata	•
DIOK	Diopatra Desmarestia	ligulata	·
DOFE	Dodecaceria	fewkesi	
DOFE			•
DP	Dictyota	spp.	•

#### Last Modified:5/6/2009

SP_CODE	GENUS	SPECIES	SIZE
DU	Dictyopteris	undulata	
EA	Eizenia	arborea	(>5 cm stipe length)
EAH	Eizenia	arborea	holdfast
EAJ	Eizenia	arborea	(<5 cm stipe length)
EB	Erect Bryozoan	spp.	
EC	Encrusting coralline	spp.	
ECB	Encrusting Bryozoan	spp.	
EH	Egregia	menziesii	Holdfast
ER	Encrusting red algae	spp.	
ES	Encrusting sponge	spp.	
EUCL	Euherdmania	claviformis	
EUQU	Eupentacta	quinquesemita	
FB	Filamentous brown	spp.	
FR	Filamentous red	spp.	
GR	Gelidium	robustum	
GS	Gracilaria	spp.	
HART	Hiatella	arctica	
HC	Hymenamphiastra	cyanocrypta	
HIP	Hippodplosia	Insculpta	
IR	Iridaea	spp.	
LI	Lithothrix	spp.	
LINU	Lissothuria	nutriens	
LNUT	Leucilla	nuttingi	
LOCH	Lophogorgia	chilensis	
LS	Laurencia	spp.	
LX	Laurencia	spectabilis	
MC	Mytilus	californianus	
MH	Macrocystis	pyrifera	holdfast
MT	Membranipora	tuberculata	
MUCA	Muricea	californica	
NA	Nienburgia	andersoniana	
NEO	Neoagardhiella	baileyi	
OBSP	Obelia	spp.	
OPES	Ophioplocus	esmarki	
PA	Phragmatopoma	californica	
PACA	Parapholas	californica	
PAFI	Pachycerianthus	fimbratus	
PAST	Paracyathis	stearnsi	
PH	Pterygophora	californica	Holdfast
PHSE	Phycodrys	setchellii	
PHSP	Phyllactis	spp.	
PHTO	Phyllospadix	torreyi	•
PL	Prionitis	lanceolata	
PLAB	Phidolopora	labiata	•
PLUM	Plumularia	spp.	•
POLA	Polyneura	latissima	
PRUB	Pachythyone	rubra	•
PU	Pholad Unidentified	•	•
PYST	Pychnoclavella	stanleyi	•
R	Rhodymenia	californica	•
RAT	Red Algal Turf	spp.	

#### Last Modified:5/6/2009

SP_CODE	GENUS	SPECIES	SIZE
REKO	Renilla	koellikeri	
RP	Rhodymenia	pacifica	
S	Sand		
SABW	Sabellid worm		
SAFU	Sarcodiotheca	furcata	
SAGA	Sarcodiotheca	gaudichaudii	
SAMU	Sargassum	muticum	
SC	Spheciospongia	confoederata	
SCCA	Scinaia	confusa	
SE	Serpulorbis	squamiger	
SELO	Scytosiphon	lomentaria	
SH	Shell debris	•	
SS	Shallow Sand		
ST	Salmacina	tribranchiata	
STIN	Stenogramme	interrupta	
STMO	Stylela	montereyensis	
TALE	Taonia	spp.	
TC	Thalamoporella	californica	
TEAU	Tethya	aurantia	
UAB	Unidentified Arborescent Bryozoan	spp.	
UBB	Unidentified brown blade	spp.	
UEC	Unidentified erect coralline	spp.	
UIH	Unidentified hydroid	spp.	
UM	Unidentifiable tube mat	spp.	
UNAN	Unidentified anemone	spp.	
URLO	Urticina	lofotensis	
UT	Unidentified compound tunicate		
UV	Ulva	spp.	
WK	Weeksia	spp.	
ZOMA	Zostera	marina	

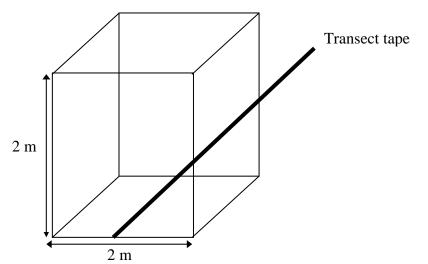
#### Fish Overview:

The purpose of fish sampling is to determine the abundance, size, and species composition of reef fish on each transect. The observer always notes horizontal visibility for the transect using the meter tape as a guide. Fish species are recorded using four letter species codes where the code generally represents the first letter of the genus followed by the first three letters of the species name. For example, kelp bass, *Paralabrax clathratus* = PCLA.

# **Fish Sampling**

- The observer locates the transect start and clip a meter tape in to the 0 bolt.
- The diver swims along an average heading given on the transect maps.
- An observer swims the length of the 40m transect, approximately 1m above the substrate, recording the abundance and size of all fish individuals encountered within a predefined imaginary "cube". The "cube" extends 1m on either side of the transect tape (2m across) and 2m up from the substrate (2m high) (Fig. 1).
- The diver samples by scanning ahead frequently to record any transient species that pass through the "cube" while also searching beneath understory algae.
- All fish except those species counted on the cryptic swath are counted so the list of species for this sample can grow as new ones are encountered
- Care is taken by the diver to count only fish that enter the "cube". Some fish species (e.g. seniorita, *Oxyjulis californica* and kelp bass, *Paralabrax clathratus*) are attracted to divers and will follow the diver, re-entering the sampling "cube" several times. Therefore, fish that enter the sampling "cube" from behind the observer are not counted.
- A total area of 80 m<sup>2</sup> is sampled.
- Size intervals are printed on the edges of slates to help divers estimate length to the nearest centimeter
- Multiple fish are recorded as # of fish (size of fish) e.g. 6(15) which allows a range of sizes to be given for a school of fish e.g. 30(10-16). The range is then averaged during data entry.

#### Figure 4. Fish sampling "cube"



rish species List					
SP_CODE	GENUS	SPECIES	COMMON_NAME		
AUFL	Aulorhynchus	flavidus	Tube-Snout		
BFRE	Brachyistius	frenatus	Kelp Surfperch		
BOTH	Bothid	spp.	Flatfish, unidentified sp.		
BRAY	Myliobatis	californica	Bat Ray		
CAGG	Cymatogaster	aggregata	Shiner Surfperch		
CAPR	Caulolatilus	princeps	Ocean Whitefish		
CPUN	Chromis	punctipinnis	Blacksmith		
CVEN	Cephaloscyllium	ventriosum	Swell Shark		
DVAC	Rhacochilus	vacca	Pile Surfperch		
EJAC	Embiotoca	jacksoni	Black Surfperch		
ELAT	Embiotoca	lateralis	Striped Surfperch		
EMBI	Embiotoca	spp.	Surfperch, unidentified sp.		
GMON	Gibbonsia	montereyensis	Crevice Kelpfish		
GNIG	Girella	nigricans	Opaleye		
HARG	Hyperprosopon	argenteum	Walleye Surfperch		
HCAR	Hypsurus	caryi	Rainbow Surfperch		
HDEC	Hexagrammos	decagrammus	Kelp Greenling		
HROS	Heterostichus	rostratus	Giant Kelpfish		
HRUB	Hypsypops	rubicundus	Garibaldi		
HSEM	Halichoeres	semicinctus	Rock Wrasse		
MCAL	Medialuna	californiensis	Halfmoon		
NF	No fish		no fish present		
OCAL	Oxyjulis	californica	Senorita		
OELO	Ophiodon	elongatus	Lingcod		
OTRI	Orthonopias	triacis	Snubnosed Sculpin		
PCAL	Paralichthys	californicus	California Halibut		
PCLA	Paralabrax	clathratus	Kelp Bass		
PFUR	Phanerodon	furcatus	White Surfperch		
PNEB	Paralabrax	nebulifer	Barred Sandbass		
PNOT	Porichthys	notatus	Plainfin Midshipman		
PTRY	Platyrhinoidis	triseriata	Thornback Ray		
RTOX	Rhacochilus	toxotes	Rubberlip Surfperch		
SATR	Sebastes	atrovirens	Kelp Rockfish		
SAUR	Sebastes	auriculatus	Brown Rockfish		
SCAL	Squatina	californica	Pacific Angel Shark		
SCAR	Sebastes	carnatus	Gopher Rockfish		
SCAU	Sebastes	caurinus	Copper Rockfish		
SCHR	Sebastes	chrysomelas	Black and Yellow Rockfish		
SCSP	Sebastes	spp.			
SGIG	Stereolepis	gigas	Giant Sea Bass		
SGUT	Scorpaena	guttata	California Scorpionfish		
SMAR	Scorpaenichthys	marmoratus	Cabezon		
SMYS	Sebastes	mystinus	Blue Rockfish		
SPAR	Sphyraena	argentea	Pacific Barracuda		
SPAU	Sebastes	paucispinis	Boccacio		
SPUL	Semicossyphus	pulcher	California Sheephead		
SSER	Sebastes	serranoides	Olive Rockfish		
STRE	Sebastes	serriceps	Treefish		
SYNG	Syngnathus	spp.	Pipefish, unidentified sp.		
TSEM	Triakis	spp. semifasciata	Leopard Shark		
I JEIVI	111aN15	semmaserata			

# **Fish Species List**

### **SBCLTER Swath Protocol**

# **Swath Sampling**

The purpose of Swath sampling is to determine the abundance of common algae and mobile invertebrates that can easily be counted in a 1 m-wide area on each side of a 40m transect. Swath sampling is performed by an observer swimming the length of the 40m transect twice, once each on the onshore and offshore sides of the transect tape. As the observer swims, he/she holds a 1m long bar perpendicular to the transect tape and records the abundance of all targeted species encountered in each 20 x 1 m area. The total area sampled is 80 m<sup>2</sup> (Figure 5). To facilitate sampling, the abundance of each target species is recorded in each of four subsections: 0-20 m Inshore, 21-40 m Inshore, 0-20 m Offshore, and 21-40 m Offshore. The substrate beneath understory algae is searched for target species as are the undersides of ledges and crevices. No substrates or organisms are removed to expose targeted species hidden from view. Adult species are targeted with swath counts and size ranges given on the data sheet reflect this effort.

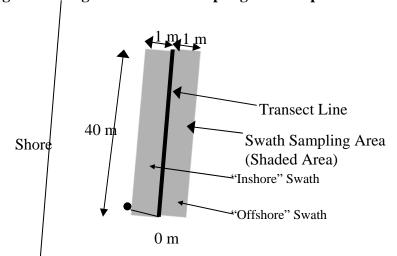


Figure 5. Diagram of Swath sampling area for permanent transects.

#### Last Modified:5/6/2009

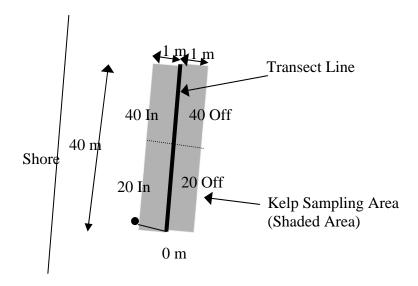
Swath Species List				
SP_CODE	GENUS	SPECIES	SIZE	COMMON_NAME
AML	Asterina	miniata	large (>25mm)	Bat Star
APCA	Aplysia	californica		Sea Hare
APVA	Aplysia	vaccaria		Spotted Sea Hare
CASP	Cancer	spp.		Crab
CRGI	Crassadoma	gigantea		Giant Scallop
CUKE	Parastichopus	californicus	•	California Cucumber
CYOS	Cystoseira	osmundaceae	(>5cm height)	
DIL	Dermasterias	imbricata	large (>25mm)	Leather Star
EA	Eisenia	arborea	(>5 cm stipe length)	
EGME	Egregia	menziesii	(>1m height)	Feather Boa Kelp
HACO	Haliotis	corrugata	•	Pink Abalone
HACR	Haliotis	cracherodii	•	Black Abalone
HAKA	Haliotis	kamtschatkana		Pinto Abalone
HARU	Haliotis	rufescens		Red Abalone
KEKE	Kelletia	kelletii		Kellet's Welk
LAFA	Laminaria	farlowii	(>15cm bld width)	
LIGL	Lithopoma	spp.	large (>25mm)	Wavey Turbin Snail
LOCH	Lophogorgia	chilensis		Red Gorgonian
LOGR	Loxorhynchus	grandis		Sheep Crab
MECR	Megathura	crenulata		Giant Key Hole Limpet
				California Golden
MUCA	Muricea	californica		Gorgonian
MUFR	Muricea	fruticosa		brown gorgonian
OCTO	Octopus	spp.	•	
OKL	Orthasterias	koehleri	large (>25mm)	Rainbow Star
PAIN	Panulirus	interruptus		California Spiney Lobster
PAPA	Parastichopus	parvimensis	•	Warty Sea Cucumber
PBL	Pisaster	brevispinus	large (>25mm)	Short Spined Sea Star
PGL	Pisaster	giganteus	large (>25mm)	Giant Sea
PHL	Pycnopodia	helianthoides	large (>25mm)	Sun Star
POL	Pisaster	ochraceus	large (>25mm)	Ochre sea star
PTCA	Pterygophora	californica	(>20 cm stipe length)	
PUPR	Pugettia	producta	•	Kelp Crab

# **Swath Species List**

#### **Kelp Sampling**

The purpose of kelp monitoring is to track the abundance and size of all *Macrocystis pyrifera* plants on permanent transects through time. Kelp sampling is performed by an observer swimming the length of the 40 m transect twice, once each on the onshore and offshore sides of the transect tape. The total sampling area is 80 m<sup>2</sup> (Figure 6). As the observer swims, he/she holds a 1m-long bar perpendicular to the transect tape and records data for all *M. pyrifera* encountered in the 1m wide area on both sides of the transect tape. Kelp data is recorded in four subsections for each transect, 0-20 m Inshore, 21-40 m Inshore, 0-20 m Offshore and 21-40 m Offshore. Each plant with any part of its holdfast located within 1 meter of the transect tape is counted. The number of fronds, measured 1 m above the holdfast, is recorded. Sub-adult plants that have a common holdfast are considered one entity.

Figure 6. Kelp sampling area years 2001-present.

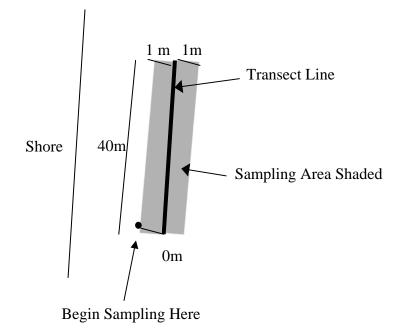


Last Modified:5/6/2009

### **Allometric Sampling**

The purpose of allometric sampling is to collect size data for adult *Laminaria farlowii* and *Pterygophora californica* individuals to estimate the biomass of each species over time. Adult individuals are defined as follows and hereafter reference to adults will imply individuals in the following size classes: adult *Pterygophora:* stipe length  $\geq$  20cm, adult *Laminaria:* blade width  $\geq$  15cm. Only individuals falling into these size categories are sampled in this survey. Allometric sampling is conducted by an observer swimming along the length of a 40m transect tape twice, once on the onshore and offshore side. As the observer swims, he/she holds a 1m long bar perpendicular to the transect tape and records the total number of *Pterygophora* blades  $\geq$  30cm and the total length of each *Laminaria* blade  $\geq$  30cm for each ADULT individual encountered. Once a sample size of 30 individuals of each species is reached, sampling is terminated and sampling area is recorded. If less than 30 individuals are present in the 40m x 2m swath, sampling is terminated; i.e. maximum sampling area=80m<sup>2</sup> (Figure 7).

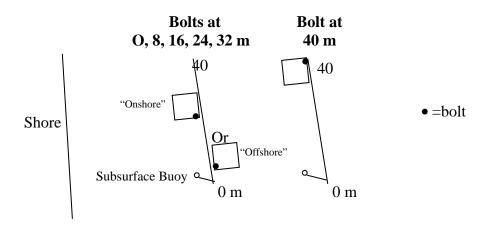
Fig. 7. Allometric Sampling



#### **Detritus Collection**

The purpose of detritus collection is to estimate the amount of drift algal biomass available on a given sampling day. Beginning in the winter of 2008 Drift sampling is conducted by the observer performing the quadrat survey. This diver collects any detritus located within the one square meter areas sampled for the quadrat surveys. All drift should be collected including algae on invertebrates i.e. urchins and anemones. Drift falling partially into the sampling area is cut as only the portion falling within the sampling area should be collected. Detritus is collected in 6 quadrats (Fig 8) for each transect. Drift from each quadrat is collected in a separate mesh bag and brought back to the lab to be identified to species and weighed. The bag number for each quadrat is recorded on the Quad datasheet.

Fig 8. Detritus Collection Quadrats



# **Urchin Count**

The purpose of Urchin Count is to collect data that can be used to create a size distribution curve for urchins at the LTE sites. This could eventually lead to a biomass estimate for urchins counted in the Quadrat Survey. Along each transect sampled an observer will measure the maximum test diameter to the closest half centimeter for both *Strongylocentrotus franciscanus* (red) and *Strongylocentrotus purpuratus* (purple). In this survey an observer will attempt to collect size data for 50 purple and 50 red urchins. The observer should evenly space the urchins sampled along the 40 meter transect in areas of high urchin densities like barrens. Sometimes urchins may not be present along the transect, in this case the diver can swim up to 2 meters off the transect to locate nearby urchins to measure.

Fig 9. Urchin Measurement

